



Tropical Weather Briefing

August 28, 2012 700 AM CDT

National Weather Service Weather Forecast Office Slidell, LA



Current Satellite







Tropical Storm Isaac

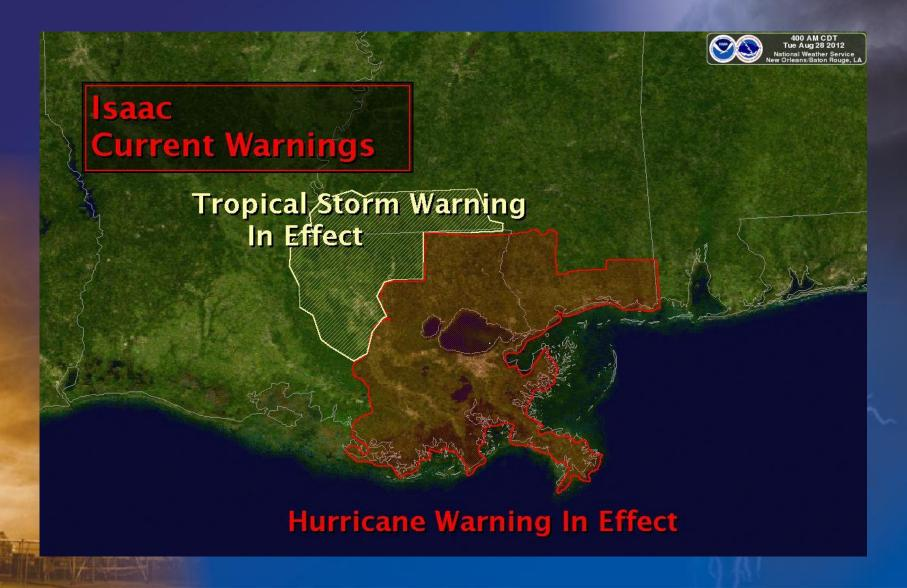






Watches/Warnings





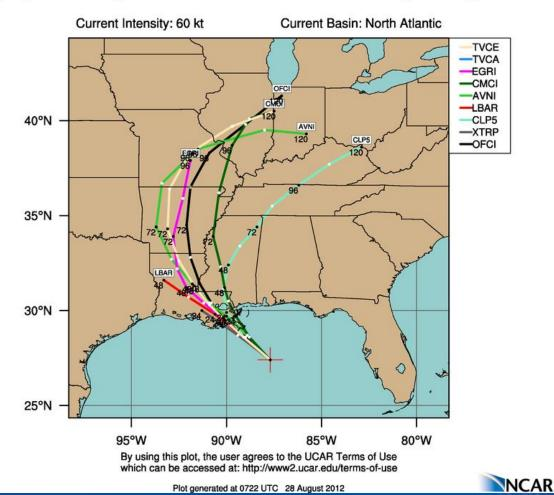


Tropical Storm Isaac Track Guidance



TROPICAL STORM ISAAC (AL09)

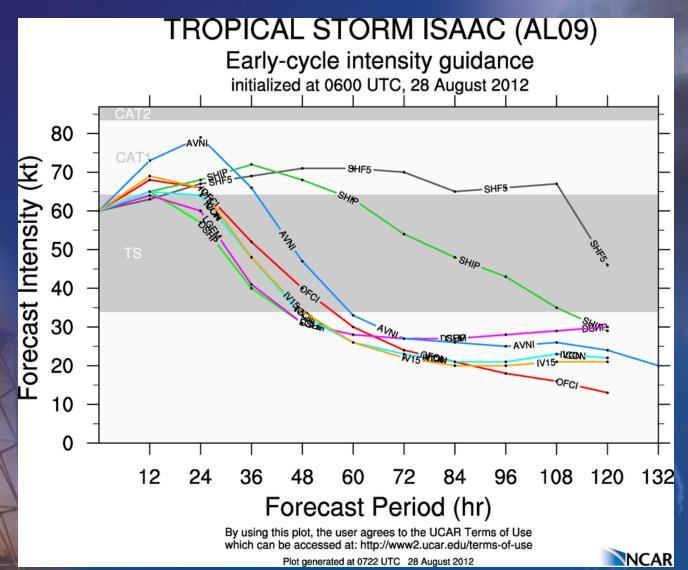
Early-cycle track guidance initialized at 0600 UTC, 28 August 2012





Tropical Storm Isaac Intensity Forecast

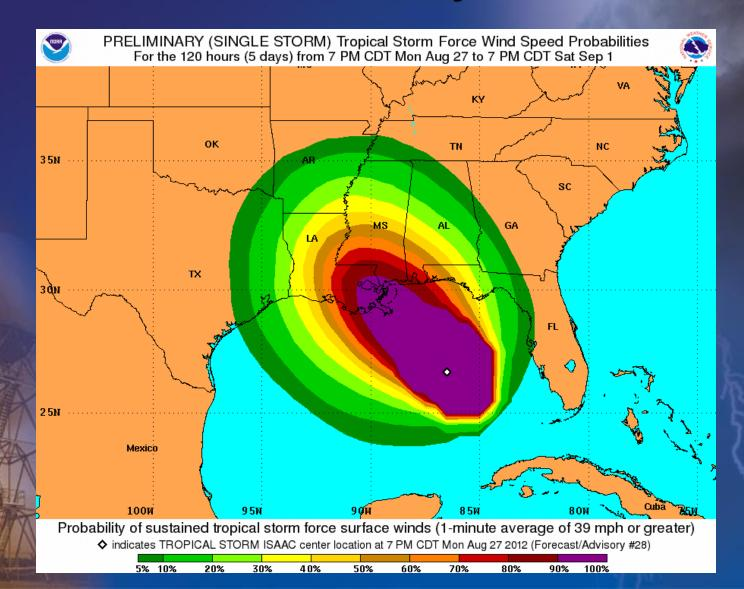






Tropical Storm Isaac TS Wind Probability Forecast

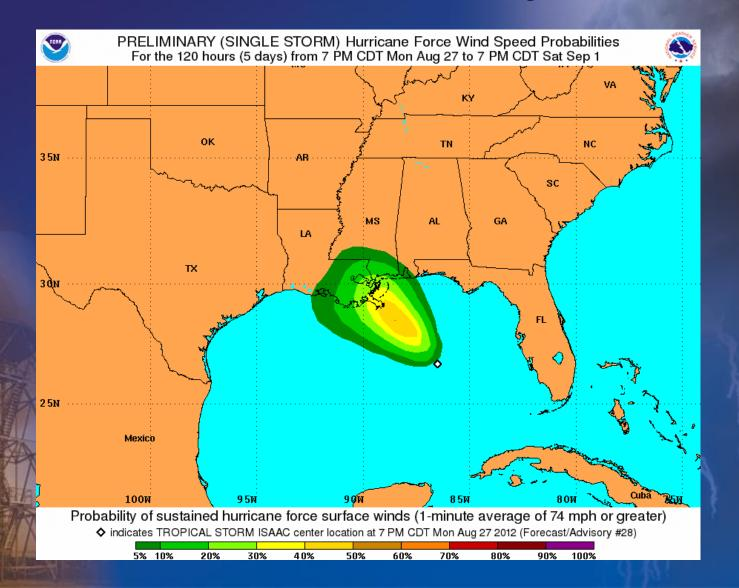






Tropical Storm Isaac Hurricane Wind Probability Forecast

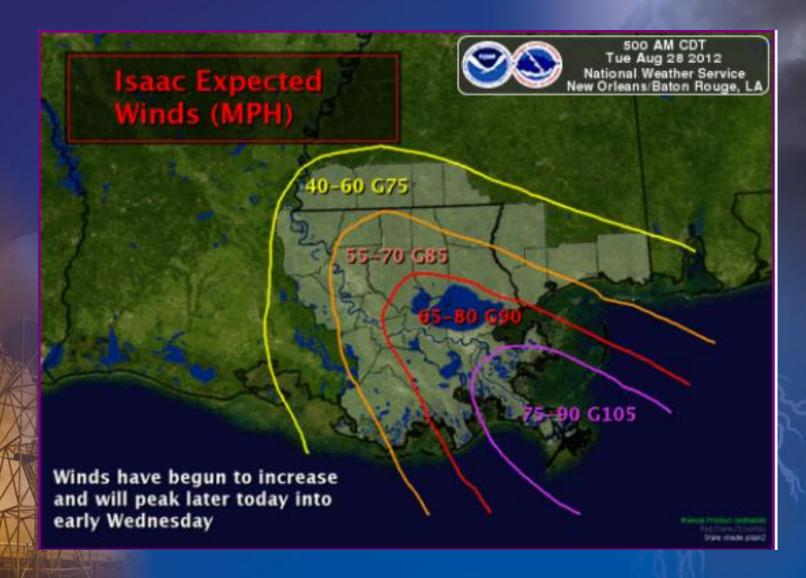






Tropical Storm Isaac Wind Forecast







Wind Speed Durations (maximum durations)



Location	Tropical Storm Force Duration (Sustained)	Hurricane Force Duration (Along track and in squalls)
Lower Plaquemines Lower St. Bernard	24-36 hrs	6-10 hrs
South Shore North Shore Hancock County	24-36 hrs	4-8 hrs
LA Florida Parishes LA River Parishes	24-36 hrs	1-3 hrs
Harrison County Jackson County	18-24 hrs	1-3 hrs
SW MS E Central LA	18-30 hrs	0 hrs (a few gusts possible)



Tide Levels



Currently in Spring Tide

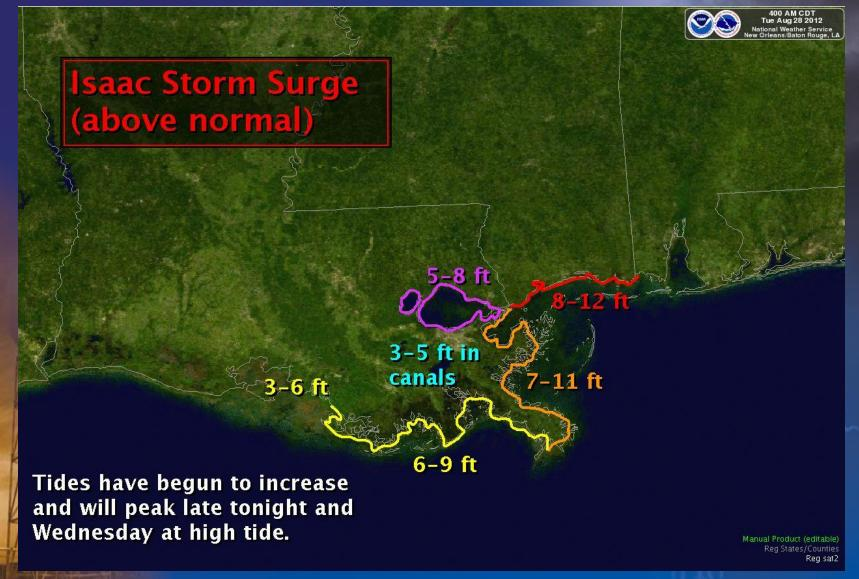
MS Coast: Tide levels increasing to 8 to 12 feet during high tide cycles Tuesday and Wednesday.

SE LA Coast: Tide levels increasing to 5 to 8 feet within Lake Pontchartrain, 6 to 10 feet west of the MS River and 7 to 11 feet east of the MS River through Wednesday high tide cycle. Possibly up to 5 feet in canals and bayous.



Tide Levels

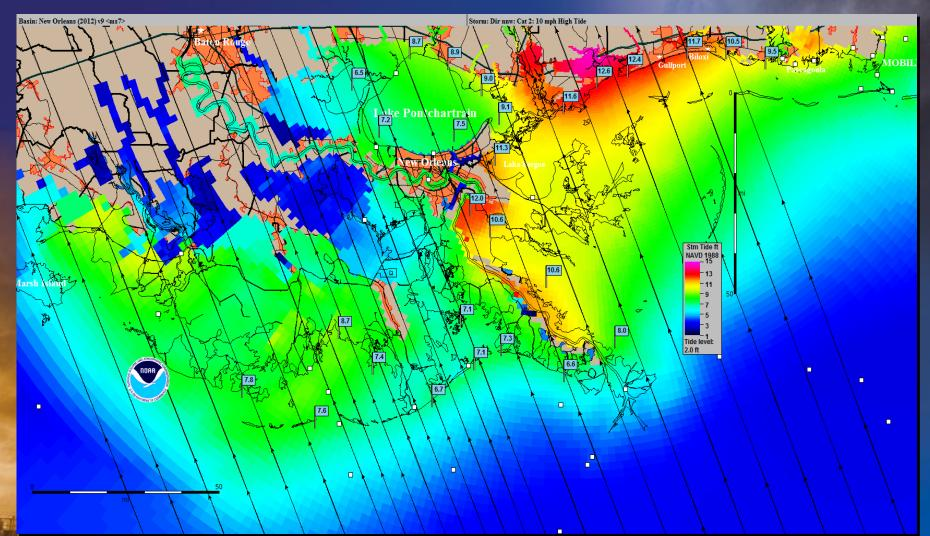






Worst case storm surge potential for all locations Cat 2 Hurricane moving NNW 10 MPH

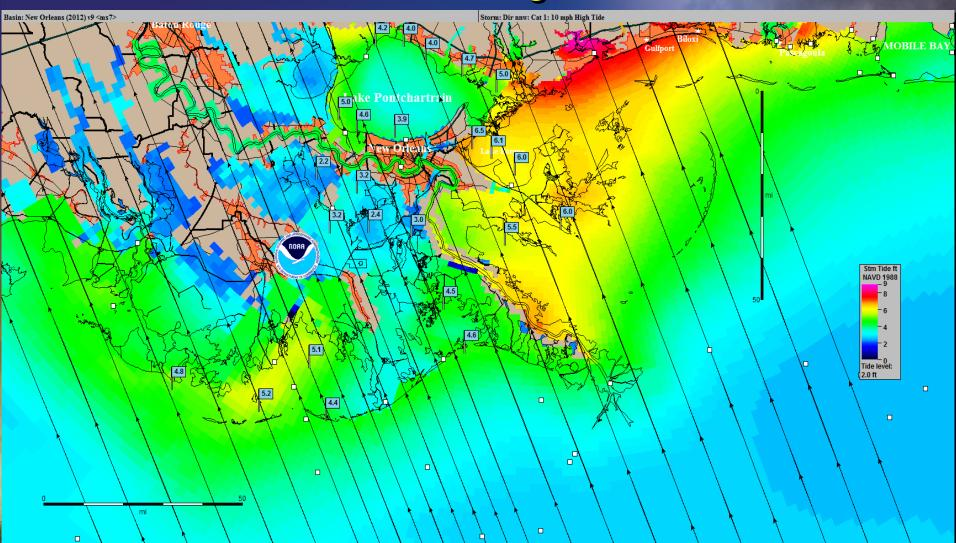






Worst case storm surge potential for all locations Cat 1Hurricane moving NNW 10 MPH

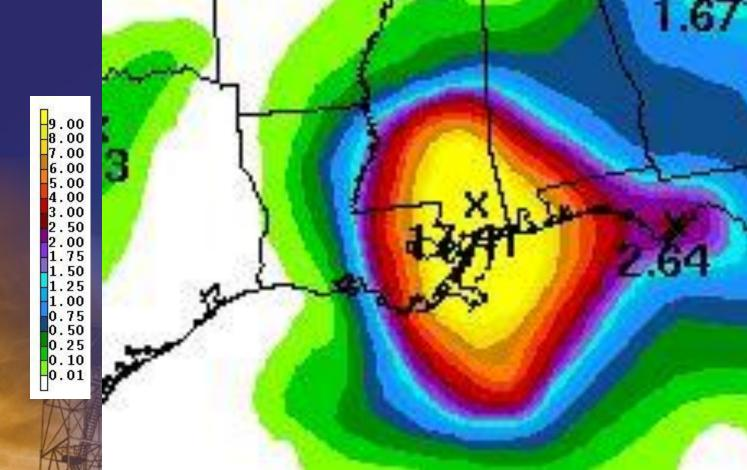






Rainfall through Wed.





DAY 1-2 OPF VALID 12Z TUE AUG 28 2012 THRU 12Z THU AUG 30 2012 ISSUED: 0724Z TUE AUG 28 2012 FORECASTER: HPC



Tornado Threat







Today

Wedneesday



Summary



- HURRICANE WARNING is in effect from Tangipahoa Parish, southward to Morgan City, eastward through coastal MS. This includes the New Orleans metro area.
- TROPICAL STORM WARNING is in effect for SW MS and E-central LA including the Baton Rouge metro area.
- Tropical Storm Isaac appears to be getting better organized near the center as pressure continues to fall and measured winds and gusts have increased slightly.
- Offshore rigs and buoys are now reporting tropical storm force wind and gusts (rigs at elevation 300-400 feet above water surface).
- Almost all of southeast LA and southern/coastal MS will be affected by this storm.



Summary



- Onset of TS winds: ongoing at the mouth of the river, and spreading northward steadily through the morning.
- Tropical Storm wind duration: 20 to 24 hours for most locations with a few locations up to 36 hours
- Hurricane force wind duration: 6 to 10 hours in areas within direct path. Hurricane force winds will mainly be experienced in squalls
- Rainfall: Storm total of 10 to 16 inches expected, some higher amounts possible. Heaviest rainfall has been occurring on north and west sides with this system so far, but this should wrap around with time.
 - Slow movement means a greater threat of heavy rain
 - Flash Flood Watch now in effect for entire area.
- Tornadoes: SPC Slight Risk today and Wednesday.



Next Update



- Emails with updated slides will be sent.
- Next webinar will be Tuesday 2 PM CDT.



Contact Information



- Don't hesitate to call or email us with any questions
- (985) 649–0429, (985) 645-0357
 - Extension 4 to speak to a forecaster
- NWS Chat
 - If you don't use software(i.e. pidgin) please log into NWSCHAT live
 - https://nwschat.weather.gov/live/
 - This helps bypass the third party security issues and runs in your web browser
- E-mail: SR-LIX.Forecasters@noaa.gov
- http://www.srh.noaa.gov/lix/?n=embrief2
- http://www.facebook.com/US.NationalWeatherService.NewOrleans.gov#!/US.NationalWeatherService.NewOrleans.gov
- Follow us on Twitter: @NWSNewOrleans